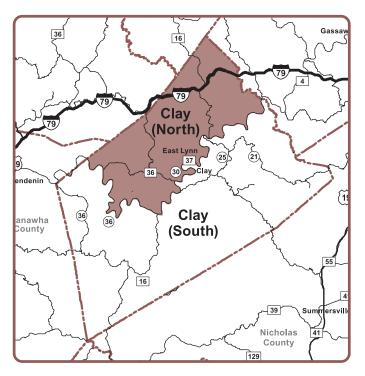
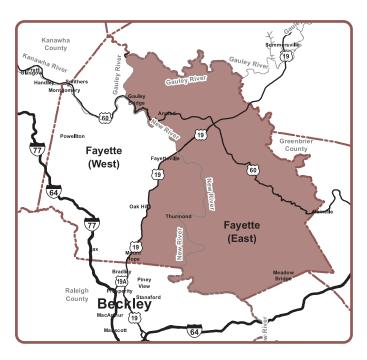
# **DEER SPLIT COUNTIES - MAPS/DESCRIPTIONS**

# ANTLERLESS SEASON KEY (See pages 15-20) Unlimited Resident and Nonresident with special regulation: bag limit of three Unlimited Resident and Nonresident: bag limit of three Unlimited Resident and Nonresident: bag limit of one Limited Resident and Nonresident: bag limit of one Closed: to all firearms deer hunting



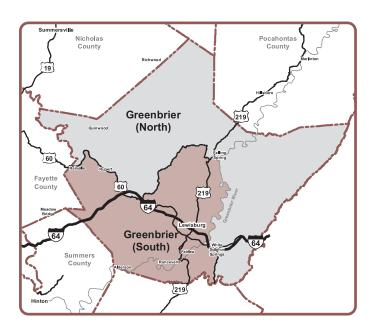
# **Clay County**

(North/South Division Line) — The Elk River forms the boundary between the northern and southern portions of the county.



# **Fayette County**

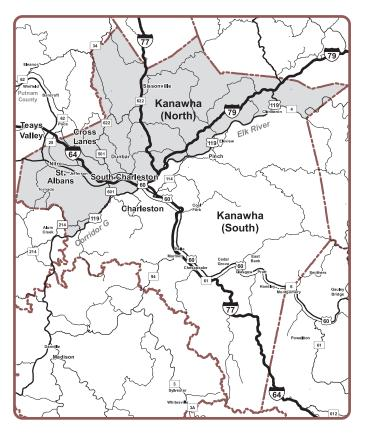
(East/West Division Line) — starting at the Raleigh County line, U.S. Route 19N to New River, then follow New River north to the Gauley River (at Gauley Bridge), then along the Gauley River to the Nicholas County line.



### **Greenbrier County**

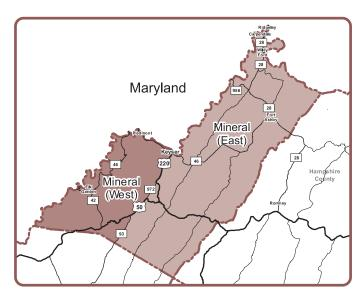
(North/South Division Line) — starting at the Fayette County line, U.S. Route 60E to CR9, CR9N to U.S. Route 219, U.S. Route 219N to CR 11 (at Renick), CR 11E to Greenbrier River, south along the Greenbrier River to I-64, I-64E to CR 60/14, CR 60/14S to Monroe County line.

# SPLIT COUNTIES - MAPS/DESCRIPTIONS DEER



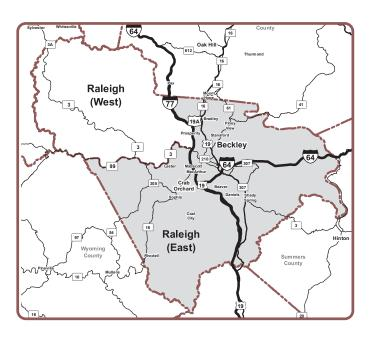
## **Kanawha County**

(North/South Division Line) — starting at the Clay County line at the Elk River, west along the Elk River to Charleston (intersection of I-64 with Corridor G), south along Corridor G to Lincoln County line.



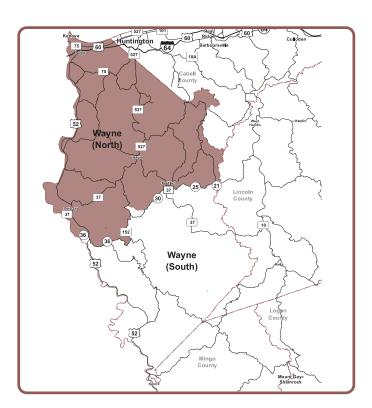
# **Mineral County**

(East/West Division Line) — starting at the West Virginia-Maryland state line, U.S. Route 220S to SR 972, SR 972S to U.S. Route 50, U.S. Route 50W to SR 93, SR 93S to Grant County line.



# **Raleigh County**

(East/West Division Line) — starting at the Wyoming County line, SR 99E to intersection with SR 3 (at Glen Daniel), then SR 3E to intersection with I-77/64 (at Beckley), then I-77N to Fayette County line.



### **Wayne County**

(North/South Division Line) - starting at the Lincoln County line, CR 21N to CR 25, CR 25W to SR 37 (at East Lynn), SR 37S to CR 30, CR 30W to SR 152, SR 152S to CR 36, CR 36W to West Virginia-Kentucky state line.